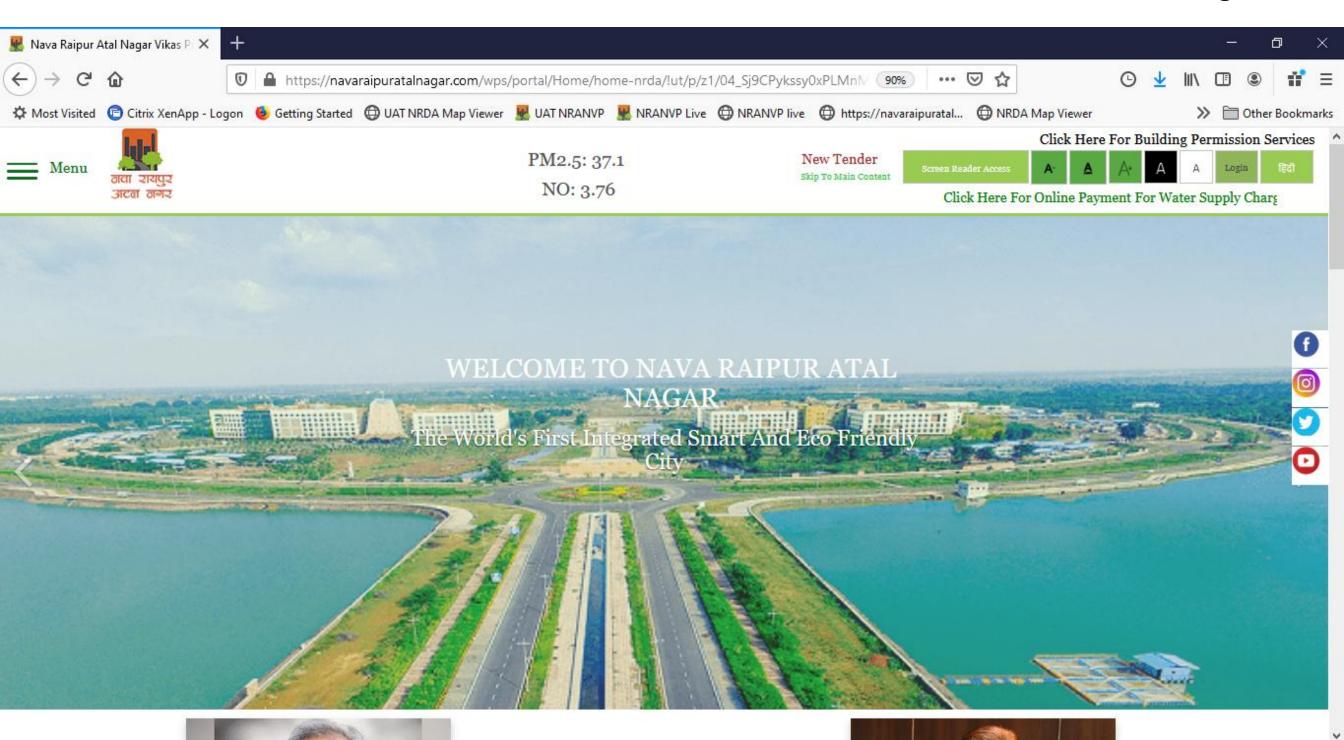
# Verify Drawing

## **Required Documents**

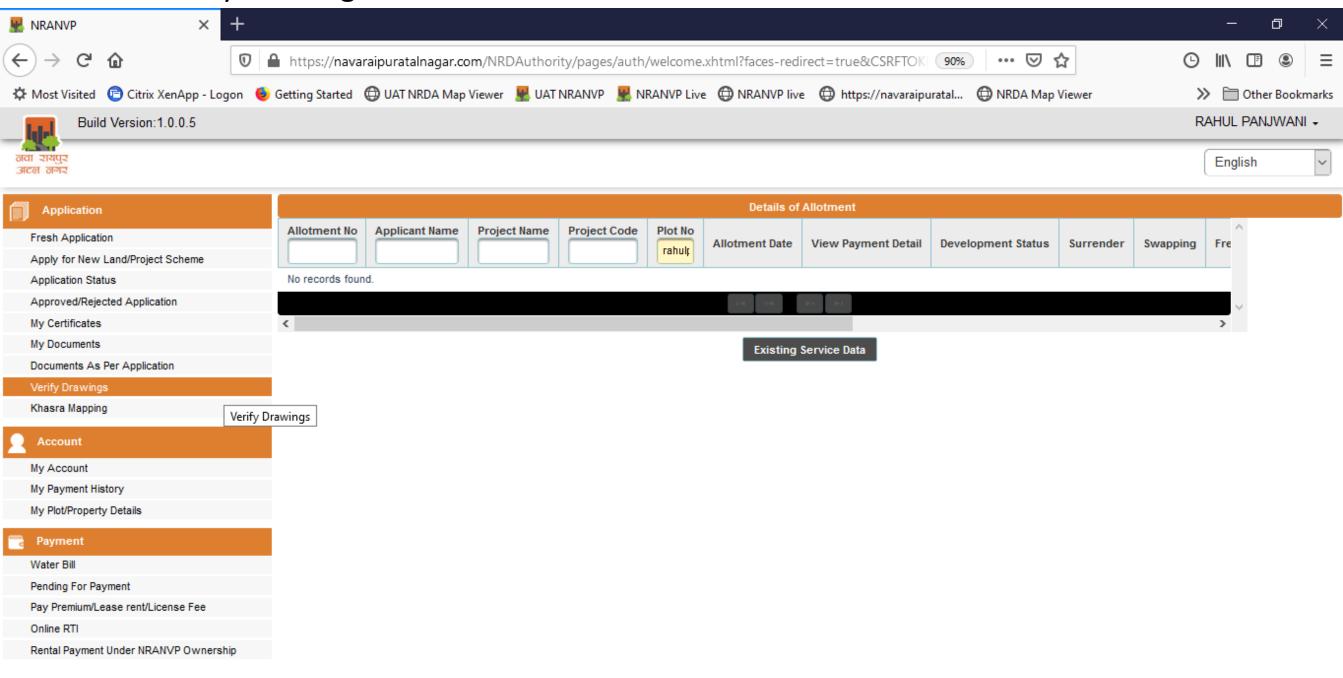
- 1. SITE PLAN
- BUILTUP PLAN
- 3. SECTION AND ELEVATION
- 4. SUBMISSION DRAWING
- \* Above all drawing to be **Uploaded in DXF** format only
- \*\*Submission Drawing Layout Page Setup to be as
  - Make Viewport in Layout
  - Paper Size ISO A1 (Landscape)
  - Scale 1:1
  - Plot Style None
  - Submission Drawing all layer in Black
- \*\*\* Before verification of drawing make sure the drawing should be as per DCR modifications and Guidelines for Preparation of Drawing

Go to website : navaraipuratalnagar.com

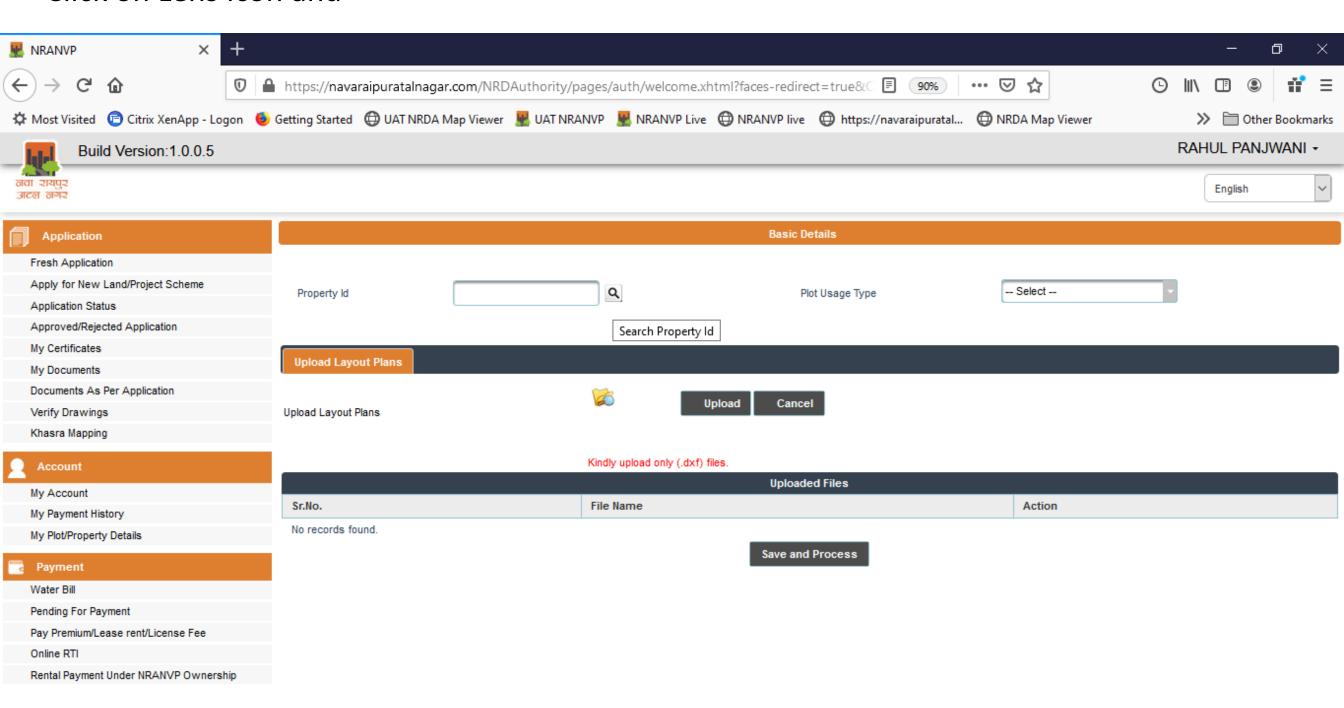
### Click on Login



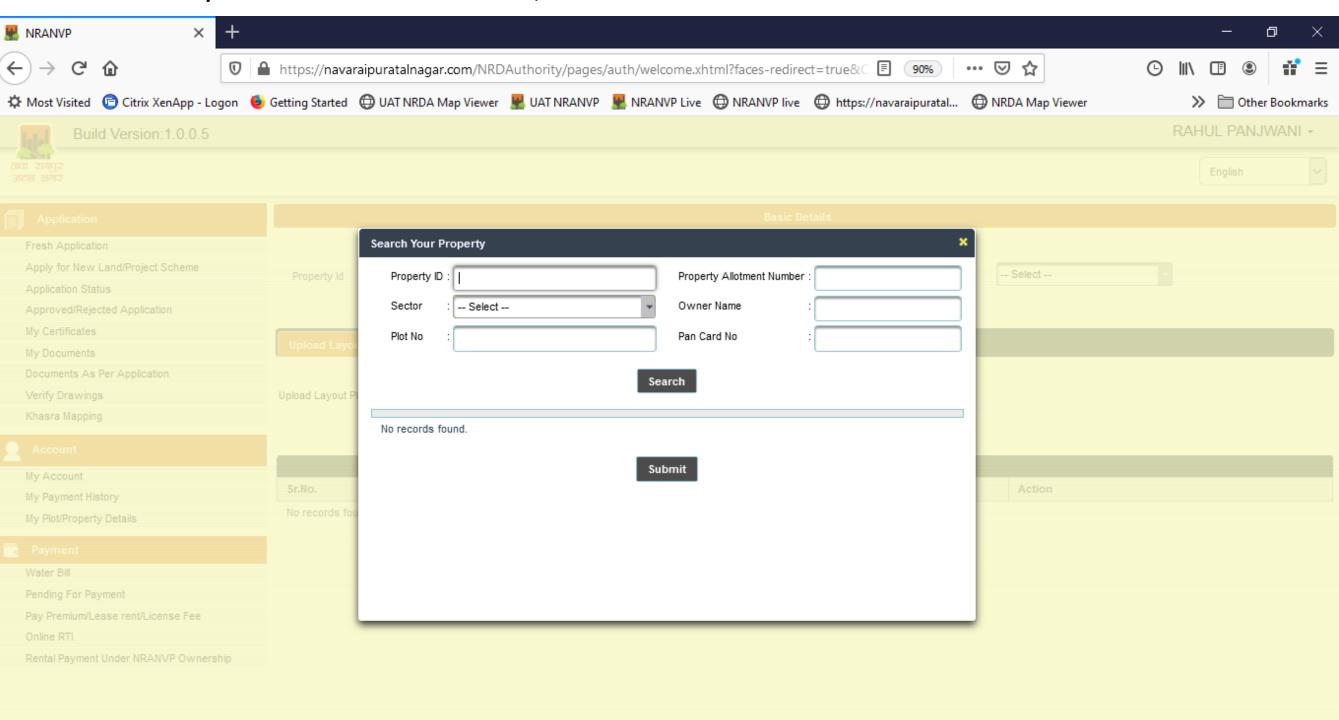
- Click on: Login to your NRANVP Registered Account
- Click on Verify Drawings

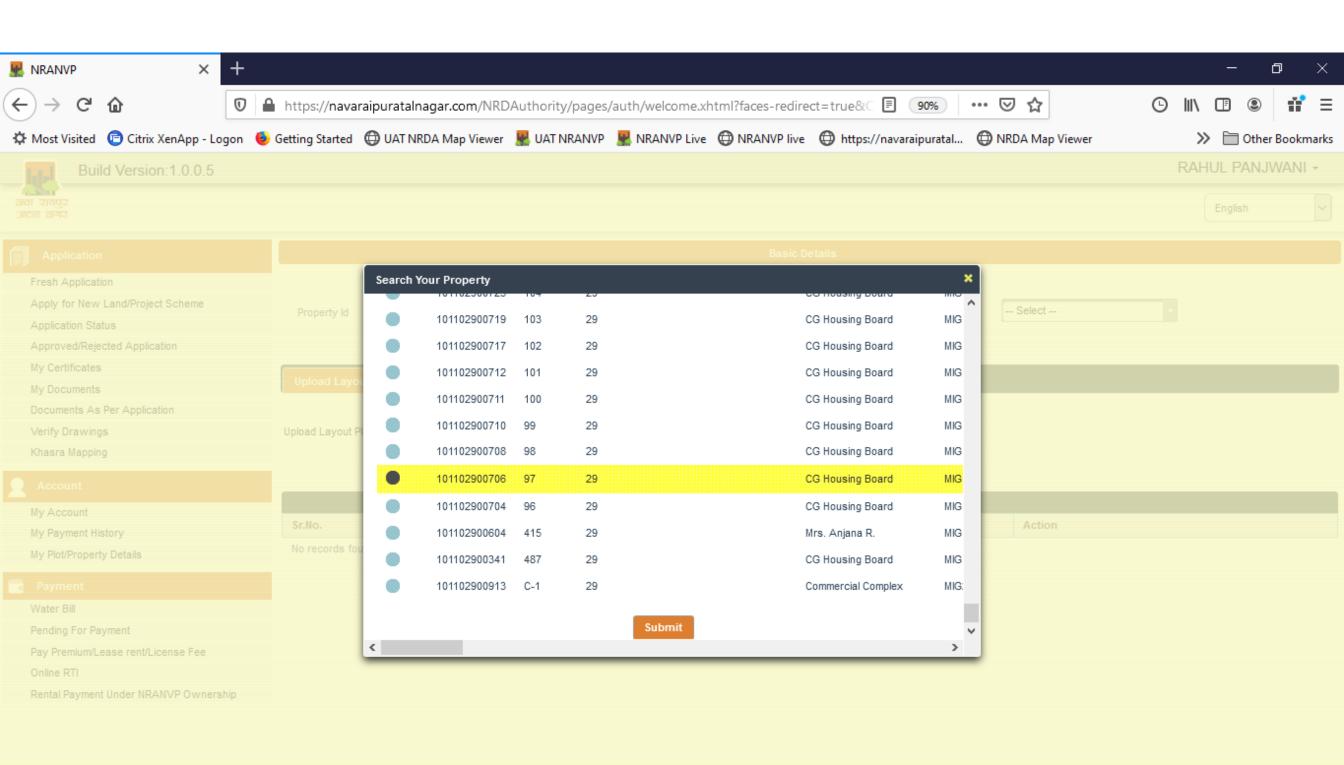


#### Click on Lens Icon and

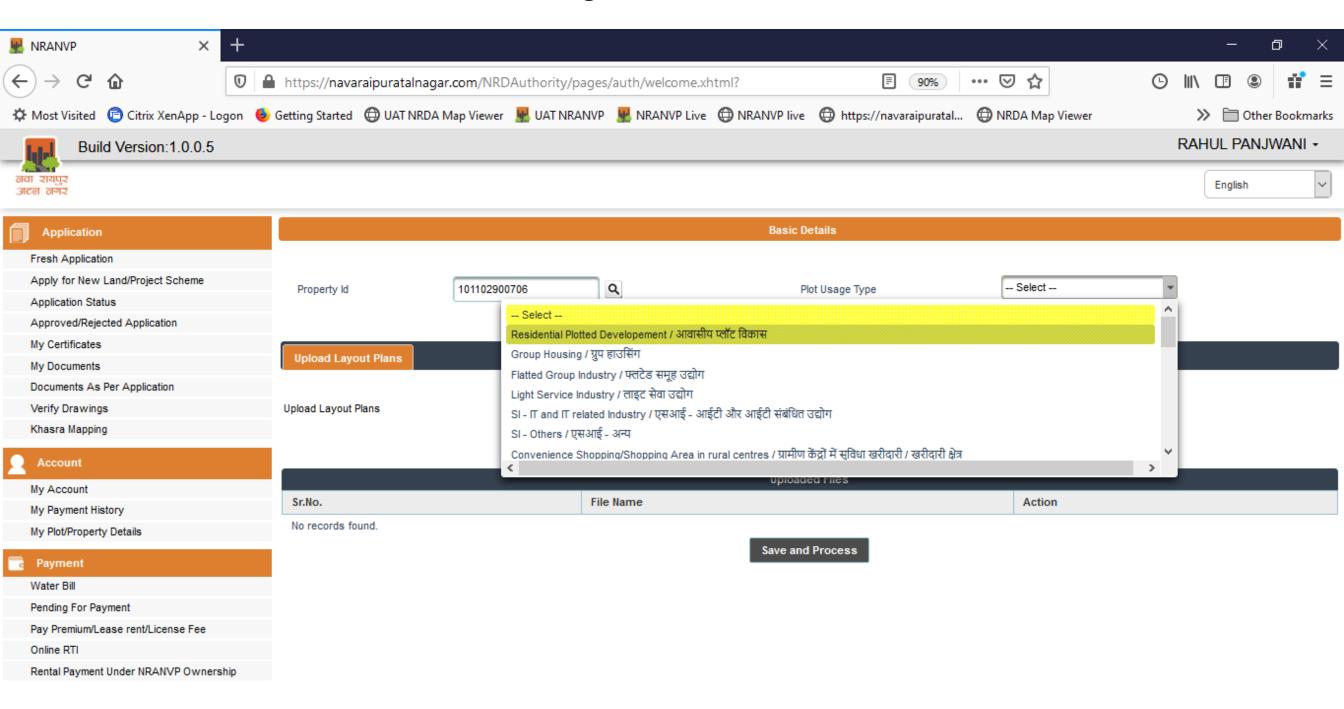


- Select your Sector and Click on Search
- •Then select your Plot form below list, scroll down and click on Submit

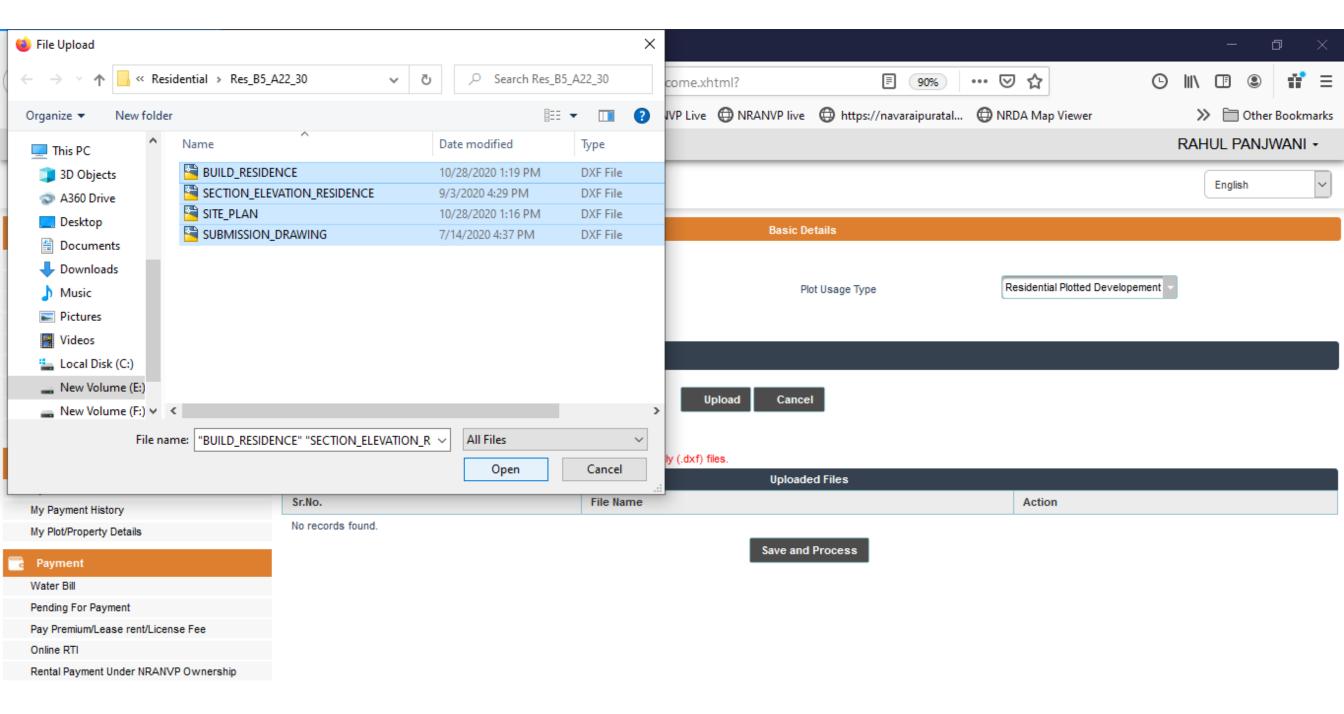




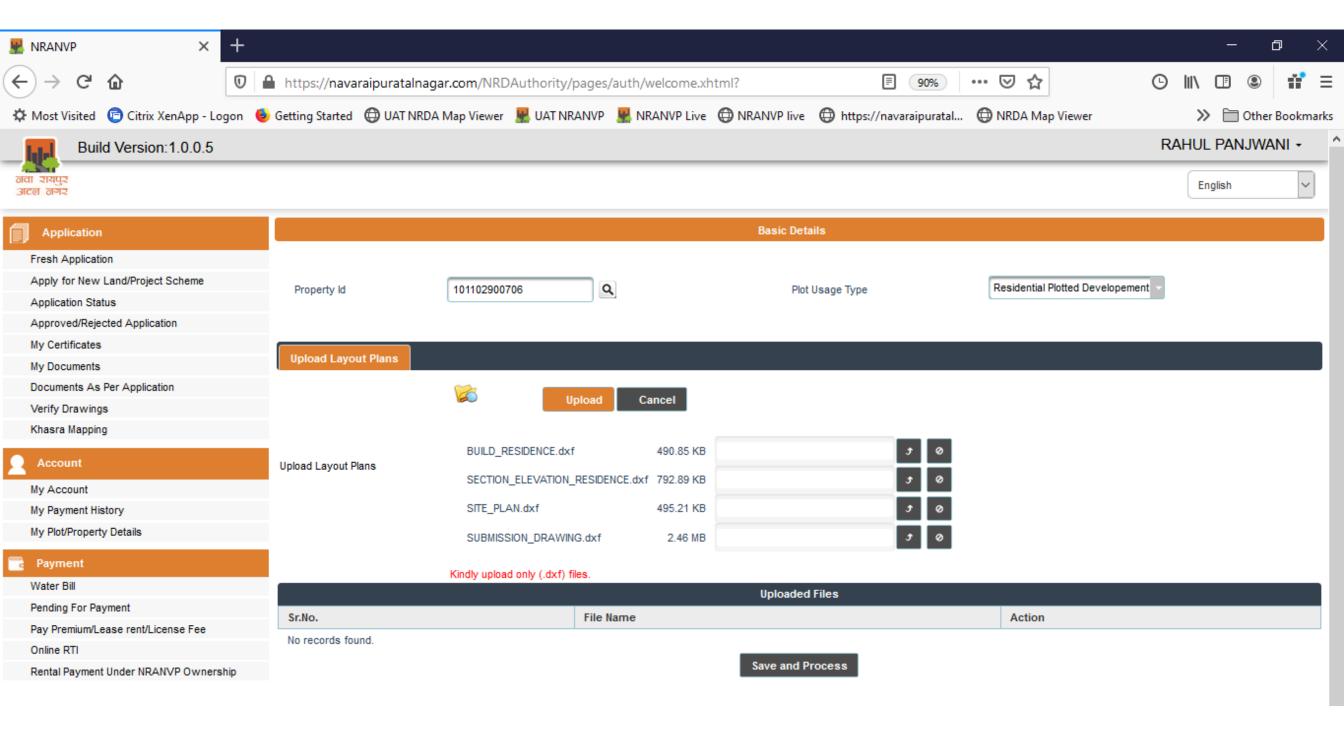
- Select Plot Usage Type
- Then Click on Folder Icon to add Drawings



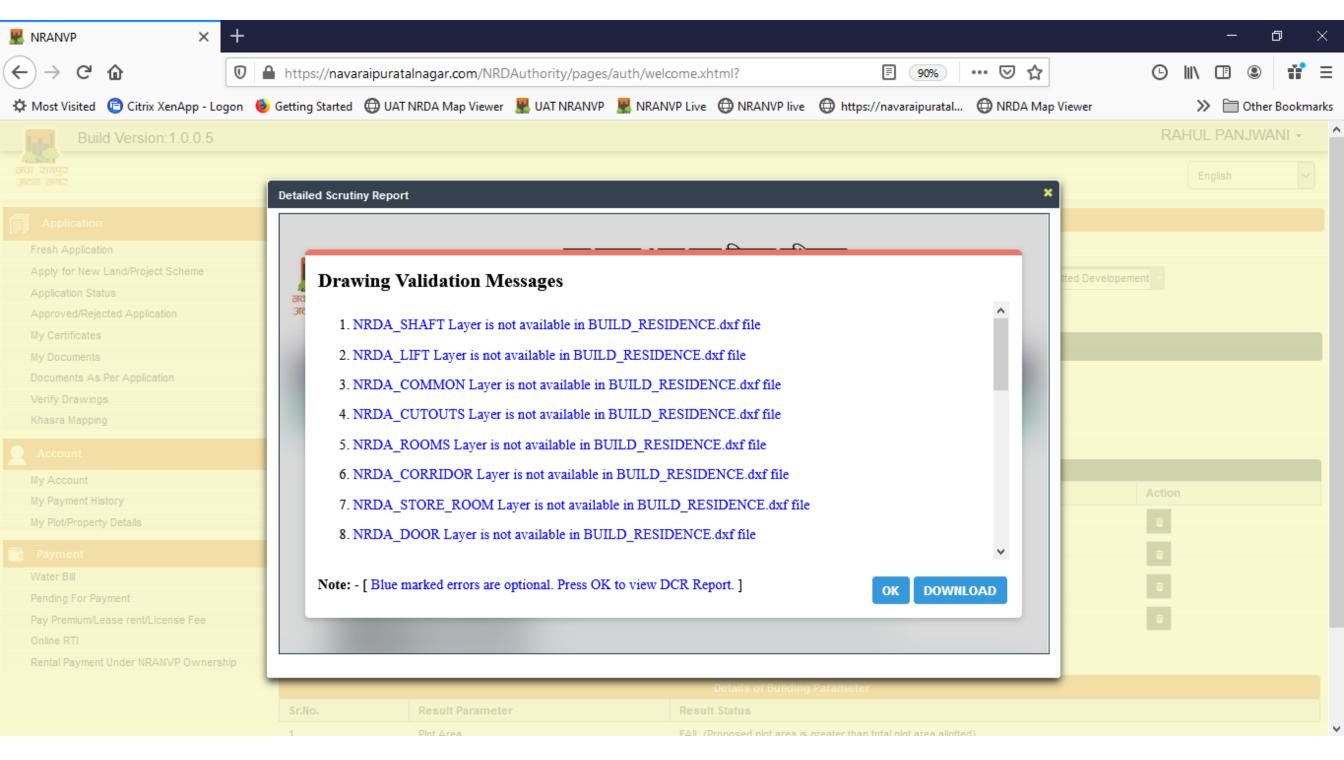
## After adding drawings (Dxf format only) click on Upload



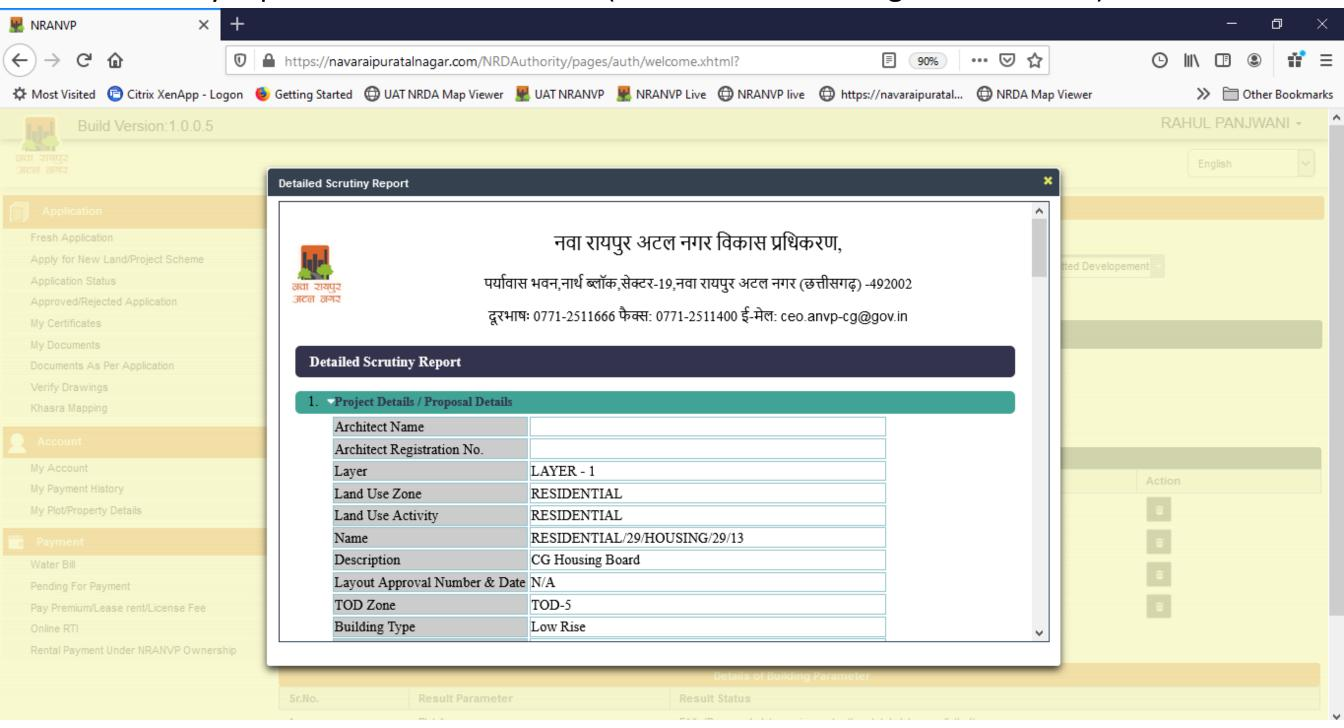
## After Uploading dxf drawing Click on Save and Process



## •Click **OK** to see Scrutiny Report



- See all Scrutiny Report by Scrolling down
- Save Scrutiny report as PDF for reference (correction in drawing for future use)



If Scrutiny Report is having no Error then you can use the drawing to Upload for Building Plan Approval Process or Alteration/Modification Process or Occupancy cum Completion Process